NOAA Wallops CDA Station GOES Data Collection System




GOES Spacecraft Constellation

- GOES-16: Prime East S/C @ 75.2° W Longitude
 - Replaced G13 18 Dec, 2017
- GOES-17: Prime West S/C @ 137.2° W Longitude
 - Replaced G15 15 Nov, 2018
- GOES-14: Storage @ 105° W Longitude
- GOES-13: Currently supporting GOES IO project
 - Will be renamed DOD-1 following acceptance by USAF
- GOES-15: Storage @ 128° W Longitude




GOES 17

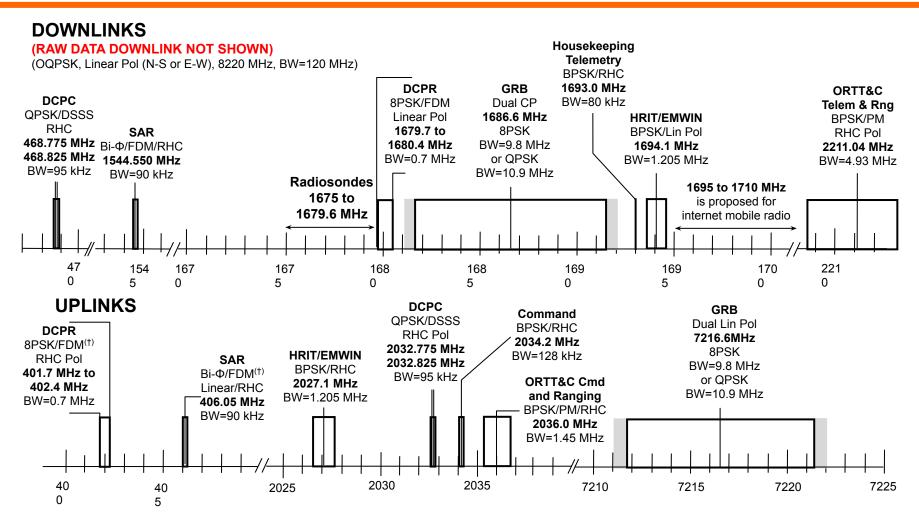


- NOAA's newest geostationary satellite series replaced GOES 15 at 137.2° West,15 Nov, 2018.
- **Reminder:** The GOES R satellite series frequency plan is different from the plan used by the GOES 13, 14 and 15 satellites. GOES DRGSs used to support the older GOES series satellites used DCS downlink in the frequency range of 1694.30 to 1694.70 MHz. The GOES R series satellites uses 1679.70 to 1680.10 MHz to support the DCS downlink.
- Note that the GOES 16 or 17 frequency plan changes do NOT affect the Data Collection Platform (DCP) UHF-Band uplink transmissions, only the L-Band downlink to NOAA and the DRGSs.
- http://www.goes-r.gov

GOES Footprints



GOES R Frequency Plan



NOTES †: DCPR (8PSK) and SAR (Bi-Φ) are individual uplinks FDM'ed in the spacecraft transponder.

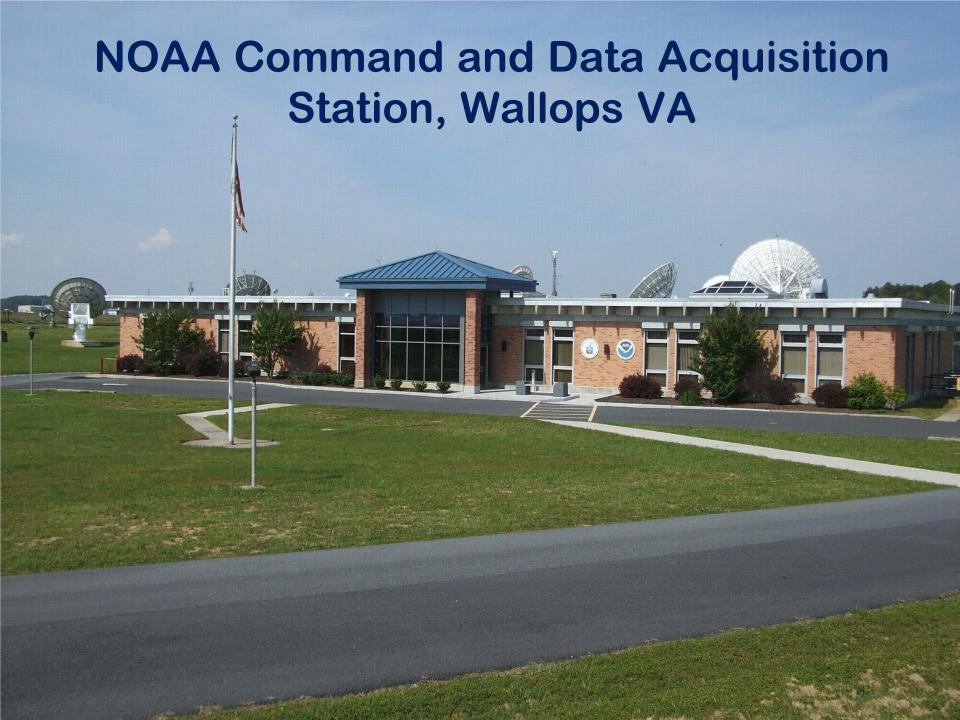
: Indicates possible extra GRB bandwidth for QPSK modulation





Wallops CDAS Backup Sites

- GOES Consolidated Backup (CBU)
 - Located in the I-79 Technology Park in Fairmont, WV
 - Provides full mission backup capability for GOES 13-17 with the exception of a DCS receive ground system.
 - Provides the Backup DCS Pilot at 401.7 MHz
- NOAA Satellite Operation Facility (NSOF)
 - Located in Suitland, MD
 - Currently holds the backup DCS receive system, including DAMS-NT, DADDS, and LRGS.
 - Tentative plans to move all DCS backup ground equipment to CBU in late 2020 / early 2021 timeframe.



NOAA Satellite Operations Facility, Suitland Md



NOAA Consolidated Backup, Fairmont WV



NOAA GOES DCS Data Services

NOAA's Office of Satellite provides GOES DCS ground system support at two facilities; the prime system is at the Wallops CDAS while the backup is at the NSOF. Wallops Operations monitors and controls both systems. The DCS supports the following dissemination services:

- National Weather Service Telecommunication Gateway (NWSTG)
 - WMO Header service from Wallops or NSOF DADDS
- Local Readout Ground Station (LRGS)
 - File sharing service from/with Wallops, EDDN & NSOF DAMS-NT
- High Rate Information Transmission (HRIT)
 - GOES R Series link, DCS data from Wallops or NSOF DADDS
- DCS Administration and Data Distribution System (DADDS)
 - Supports message filter and export functionality

DCS National Weather Service Telecommunication Gateway (NWSTG)

- DCS messages processed are embedded with a WMO header and then sent to the NWSTG for distribution.
- WCDAS and NSOF systems are both providing DCS data to the Gateway.
 This, in theory, enables the Gateway to select which stream to disseminate, with the default being Wallops is Prime.
- Wallops DCS Operators are able to determine which site (WCDAS or NSOF) is actively providing message data based on operational needs.
- Data customers using the NWSTG are largely unknown.

NOAA LRGS Configuration

- NOAA Wallops CDAS hosts 2 LRGS,
 - CDADATA:
 - LRGS Address; cdadata.wcda.noaa.gov
 - DRGS input from Wallops East & West DAMS NT demodulator applications, Primary & Backup
 - DDS Primary is NLRGS1, DDS Backup is EDDN1
 - CDABACKUP:
 - LRGS Address; <u>cdabackup.wcda.noaa.gov</u>
 - DRGS input from Wallops East & West DAMS NT demodulator applications, Primary & Backup
 - DDS Primary is CDADATA, DDS Backup is EDDN2
- NOAA Suitland NSOF hosts 2 LRGS,
 - NLRGS1:
 - LRGS Address; <u>nlrgs1.noaa.gov</u>
 - DRGS input from NSOF East & West DAMS NT demodulator applications, Primary & Backup
 - DDS Receive Primary is NLRGS2, DDS Receive Backup is CDADATA
 - NLRGS2:
 - LRGS Address ; <u>nlrgs2.noaa.gov</u>
 - DRGS input from NSOF East & West DAMS NT demodulator applications, Primary & Backup
 - DDS Receive Primary is EDDN2, DDS Receive Backup is CDADATA



NOAA LRGS Support

- WCDAS Operations monitors and maintains NOAA LRGS Network
- The LRGSs can be monitored through "LRGS Summary Status" web page, available through the DADDS webservers 1-4:
 - https://dcsX.noaa.gov
 LRGS Status
 https://dcsX.noaa.gov/lrgs/LrgsSummaryStatus.html
- The Emergency Data Distribution Network's (EDDN) 3 LRGSs can also be monitored through the LRGS Summary Status:
 - https://eddn.usgs.gov/lrgs/LrgsSummaryStatus.html
 - The EDDN LRGS servers are located at the USGS Earth Resources Observation and Science (EROS) facility located in Sioux Falls, SD.
 - https://eddn.usgs.gov/index.html

LRGS Summary Status



LRGS Summary Status

UTC: April 28, 2020 12:35:20 (Day 119)

Host Name	Status Time	LRGS Status	Primary Downlink Status	Primary Quality Last Hour	Aggregate Quality Last Hour	Msgs This Hour	Num DDS Clients	Cove LRGS Version
cdadata.wcda.noaa.gov	04/28 12:35:13	OK	DRGS:Active	99.58%	99.58%	22453	81	9.4
cdabackup.wcda.noaa.gov	04/28 12:35:02	OK	DRGS:Active	99.61%	99.61%	23995	51	9.4
nirgs1.noaa.gov	04/28 12:35:16	OK	DRGS:Active	99.61%	99.61%	24142	16	9.4
nirgs2.noaa.gov	04/28 12:35:16	OK	DRGS:Active	99.61%	99.61%	24141	14	9.4
lrgseddn1.cr.usgs.gov	04/28 12:34:51	OK	DDS:Active	99.58%	99.58%	22252	73	9.1
lrgseddn2.cr.usgs.gov	04/28 12:35:11	OK	DDS:Active	99.62%	99.62%	24105	35	9.2
lrgseddn3.cr.usgs.gov	04/28 12:35:11	OK	DDS:Active	99.58%	99.58%	22453	23	9.1

LRGS Monitor Page

LRGS: cdadata.wcda.noaa.gov

UTC: April 28, 2020 12:39:36 (Day 119) (Time reported by LRGS) System Status: Running LRGS Version: 9.4.OpenDCS-6.7w RC02 (Mar 11, 2020)

				Archive Statistics							
Messages In Storage: 77869207 Oldest Msg Time: 01/30 00:00:01						Next Idx #: 461275					
Hourly Data Collection Statistics											
	Hour:	5-6	6-7	7-8	8-9	9-10	10-11	11-12	12-13		
	GOES DRGS (Good/ParErr):	36099 / 141	36121 / 139	36087 / 142	36074 / 128	36039 / 144	36100 / 146	35994 / 138	25158 / 97		
	DDS Recv (Good/ParErr):	36130 / 189	36148 / 171	36121 / 189	36098 / 158	36072 / 185	36121 / 179	36018 / 181	25175 / 118		
	DDS Recv:Secondary (Good/ParErr):	36052 / 178	36236 / 166	36128 / 184	36092 / 152	36059 / 181	36110 / 173	35912 / 172	25278 / 119		
	Archived (Good/ParErr):	36123 / 178	36154 / 163	36121 / 179	36094 / 149	36070 / 176	36130 / 169	36021 / 162	25178 / 112		
				Downlink Statistics							
Downlink Name		Last Msg Rcv Time		Last Seq Num		Link Status		Link Params			
ORGS:Microcom-I	DRGS-BE		04/19 13:17:	08	124	6	Connected				
DDS:NLRGS1			04/28 12:39:	35	-1		Real-Time		Primary		
DRGS:Microcom-I	DRGS-PE		04/28 12:39:	36	6653	34	Connected				
DRGS:Microcom-I	DRGS-BW		04/22 15:23:	07	6367	73	Connected				
DRGS:Microcom-I	DRGS-PW		04/28 12:39:	36	3739	94	Connected				
DDS:EDDN1			04/28 12:39:	35	-1		Real-Time		Secondary		
				Client Statistics							
Slot	Host Name Us	er	Msg Count		Last Activity Time		Last Msg Time		Status		
0	- onti	hyd	22813		04/28 12:39:35		04/28 12:37:41		running		
1	- sutr	ron	51281		04/28 12:38:4	10	04/28 12	39:12	running		



High Rate Information Transmission (HRIT)

- HRIT is a GOES R series broadcast that provides the following services:
 - Reduced resolution Imagery Data
 - Emergency Managers Weather Information Network (EMWIN)
 - Data Collection System (DCS) messages
- GOES East & West DCS data is provided by the DADDS for inclusion in the GOES
 East and West HRIT broadcasts.
- GOES HRIT coverage extends well beyond the CONUS coverage offered by DOMSAT.
- GOES HRIT services can be supported by a 1m to 1.2m receive antenna system.
- For more information on the GOES HRIT system:
 - https://noaasis.noaa.gov/GOES/HRIT/about_hrit.html
 - https://www.goes-r.gov/users/hrit.html




DADDS Webservers https://dcs1.noaa.gov/





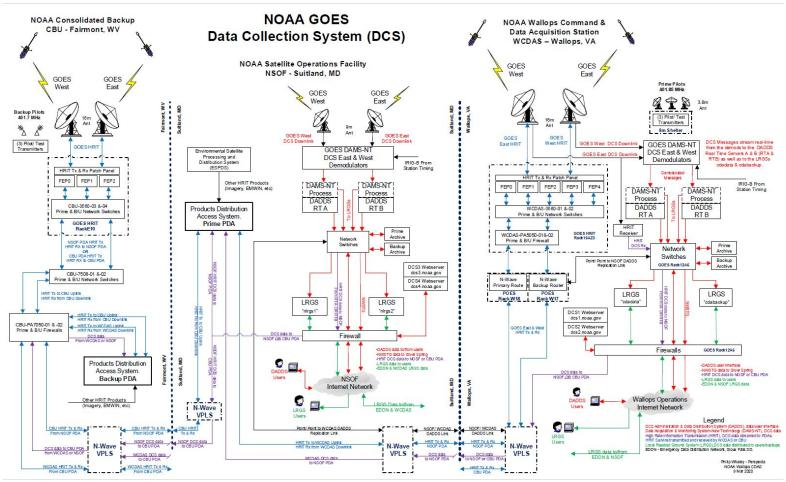
DADDS Webservers System Information







NOAA DCS System Diagram



NOAA Wallops CDAS DCS Support Contacts

- Wallops Help Desk: 757-824-7450, wdcs@noaa.gov
 - 24/7 Technical Support for DCS, LRGS, DADDS, HRIT
- Travis Thornton: 757-824-7316, joseph.t.thornton@noaa.gov
 - ☐ WCDAS Operations Shift Supervisor
 - DCS Operations Team Lead
- Matthew Sullivan: 757-824-7360, matt.g.sullivan@noaa.gov
 - □ DCS RF Systems Specialist
 - WCDAS Frequency Spectrum Manager

Acronyms

- NOAA: National Oceanic and Atmospheric Administration
 - ☐ Office/Agency of the Department of Commerce.
- **NESDIS**: National Environmental Satellite, Data, and Information Service
 - □ Line of NOAA
- OSPO: Office of Satellite and Product Operations
 - Suitland MD, Wallops VA, Fairbanks AK, College Park MD
- NSOF: NOAA Satellite Operations Facility, Suitland, MD
- WCDAS: Wallops Command and Data Acquisition Station, VA
- **FCDAS**: Fairbanks Command and Data Acquisition Station, AK
- WBU: Wallops Backup, Goddard Space Flight Center, MD
- CBU: Consolidated Backup Facility, Fairmont, WV
- DADDS: Data Collection System (DCS) Administration & Data Distribution System
- DRGS: Direct Readout Ground System
- LRGS: Local Readout Ground System
- **LRIT:** Low Rate Information Transmission, GOES 13, 14 & 15 broadcast
- HRIT: High Rate Information Transmission, GOES R Series (G16)
- NWSTG: National Weather Service Telecommunications Gateway



DCP Test Channels

- GOES East
 - 300 bps
 - 195 for CS1 & CS2 (401.992000 MHz)
 - 1200 bps
 - 99A/197 for CS1 (401.995000 MHz)
 - 198 for CS2 (401.996500 MHz)
- GOES West
 - 300 bps
 - 196 for CS1 & CS2 (401.99350 MHz)
 - 1200 bps
 - 99A/197 for CS1 (401.995000 MHz)
 - 198 for CS2 (401.996500 MHz



Abnormal Response Messages (ARM) Or Information Messages (IM)

- 'G': Good Message also transmitted with all messages except '?' and 'M'.
- '?' : Parity Error(s).
- 'A': Correctable address
- 'N' : PDT Incomplete
- 'T': Overlapping time error. A message was outside of, but overlapping its window.
- 'U': Non-overlapping time error. Message completely out of its defined window.
- 'W': Wrong channel
- 'M': A self-timed message was not received at all, received on wrong channel, not completely inside a window or an overlapping window.
- 'B': Non-correctable: Available on the DADDS Website message data. Messages with bad addresses are not disseminated.
- 'I': Invalid address. Available on the DADDS Website message data. Messages invalid addresses are not disseminated.

CHANNEL STATS

PROCESS STATS

MESSAGES PLATFORMS

CHANNELS

RADIOS

GROUPS

AUDITS

WELCOME, MATTHEW SULLIVAN .

USERS NETLISTS & FILTERS DEFAULT FILTER î Ê NETLISTS FILTER CLEAR **EXPORT** 100 LEN **ADDRESS** GROUP CHAN BAUD SIGNAL NOISE QUALITY FREQ CAR TIME **END TIME** TIME ARM SCID TYPE MESSAGE DATA 45D657D6 WSCCAL 221 300 42.7 3.0 99.8 5.9 19/266 19:18:52.900 19/266 19:18:57.790 4.892 16 CS2 154 :HG 3 #5 936 644 936 646 936 654 936 650 936 638 G 19/266 19:18:57.597 3370B29A NOANOS 209 300 44.3 1.9 100.0 -4.6 19/266 19:18:54.273 3.321 G 16 CS1 95 "P87707771AOO~]@@L0FLS1AK[@DAEEEG>AKO3@BBM@Z4DT5DV. 3D299066 INAMEH 39 300 48.4 100.0 0.1 19/266 19:18:52.280 19/266 19:18:57.587 5.309 16 CS1 170 1.8 G BB1C@CB@CB@CB@CB@CB@CB@CB@CB@CB@CB@CB@CB@TZ@R|APWA. 159 CS2 336496D2 NOANOS 300 43.2 1.8 100.0 1.8 19/266 19:18:54.293 19/266 19:18:57.487 3.196 G 16 89 "P90870961KYI@@@@L0FLS!@GN@G@.@GI3@ZEKAR4BK5B?6"|=. 33406282 NOANOS 65 42.6 100.0 -0.5 19/266 19:18:54.287 19/266 19:18:57.483 3.198 CS1 300 2.6 G 16 "P84657051B\P@F@@L0FLS8AVL@P@#AVV3@DCD@G4CW5CB6'B<... 15B5B528 MEXGAS 169 300 46.7 100.0 -1.5 19/266 19:18:48.127 19/266 19:18:57.407 9.283 G 16 CS1 319 2 18:20:00 65,47,9.0,16.0,31.2,40,880.9,0.00,#2. 1.8 E14116F4 SARA14 37 300 37.0 3.5 98.8 5.0 19/266 19:18:53.870 19/266 19:18:57.387 3.515 G 16 CS2 101 BBST@PJM{N@LQ@PJ@OQM|T@LO@PG@OZM}E@LM@P\@N}M}V@LJ@. CAC12AFA ONFIRE 91 300 36.5 5.0 89.4 25.1 19/266 19:18:53.253 19/266 19:18:57.363 4.112 G 16 CS1 125 " 013.5 088 010.6 018.1 029 000.00 //... CAC12AFA **ONFIRE** 91 300 36.5 5.0 89.4 25.1 19/266 19:18:53.253 19/266 19:18:57.363 4.112 U 16 CS1 427 DADDS: PLATFORM [CAC12AFA] OWNER [ONFIRE] LOCATI. DADDS: PLATFORM [CAC12AFA] OWNER [ONFIRE] LOCATION [REPLCHAN37] DECLARED [19/266 19:18:02] PDT FIRST [00:18:00] PERIOD [01:00:00] WINDOW [00:10] PDT [19/266 19:18:00.000] TO [19/266 19:18:00.000] VINI [00:10.000] PRI CHAN [91-5] MSG [19/266 19:18:53.252] TO [19/266 19:18:53.252] TO [19/266 19:18:50.200] CHAN [91] LATE BY [00:00:47.364] UNEXPECTED MESSAGE COMPLETELY OUTSIDE OF PDT WINDOW (LATE): NEAREST PDT SHOWN QUEHYD 67 300 46.2 100.0 -0.5 19/266 19:18:48.367 19/266 19:18:57.193 8.828 G 16 CS1 302 "+13.6 +11.0 -13.4 0.19266.191700.294.999.294.997 47A3D0EA 2.1 CE711820 CESWL1 162 300 41.2 2.5 99.8 0.6 19/266 19:18:49.200 19/266 19:18:57.163 7.964 G 17 CS₂ 268 285.50 265.51 -99 17452 24.65 -0.03 -99.9 0... DD5B76CA USGS01 164 39.4 100.0 19/266 19:18:54.193 19/266 19:18:57.077 2.883 CS₂ BST@AI@LP@AU@K?@AU@KL@AZ@K[@AW@KF@AN@JY@AZ@JI@AP@. 300 2.8 -3.3 G 17 77 CELRP1 177 3.0 99.8 -0.8 19/266 19:18:50.277 19/266 19:18:57.010 CE61748A 300 36.9 6.733 G 16 CS2 221 BA12C816 REMABR 21 40.2 2.1 99.8 19/266 19:18:52.313 19/266 19:18:57.010 4.698 CS2 300 -1.4 G 16 145 A916 2019-09-23 19 14 4 41 35 9 37 7 35 4 34 3541E3A0 HIGUOH 216 300 43.6 1.3 100.0 -0.219/266 19:18:50.297 19/266 19:18:56.857 6.559 G 17 CS2 215 ":PRS 1 #1 4400 4412 4430 4398 4465 4588 4419 4668. 56B06B00 CHLDOH 47 300 42.0 2.0 100.0 6.8 19/266 19:18:53.060 19/266 19:18:56.847 3.787 G 16 CS₂ 113 013.6 006.3 236.5 006.1 072.6 -00.3 014.2 000.0.. CS1 15C46416 **MEXNMS** 141 300 49.3 1.8 100.0 22.3 19/266 19:18:47.360 19/266 19:18:56.760 9.400 G 16 323 2 18:20:00 56,64,9.0,15.7,34.2,45,959.2,0.00,96. 25 19/266 19:18:53.290 CS1 CE772D74 CELRL1 300 38.8 2.8 99.8 0.4 19/266 19:18:56.757 3.467 16 101 BB1C@NP@NQ@NQ@NQ@NR@NR@NR@NS@NS@NS@NS@NS@NT@NT@NT@. 16FDD552 USGS01 29 300 36.6 3.5 98.3 2.3 19/266 19:18:54.500 19/266 19:18:56.737 2.239 G 16 CS2 53 `BCT@ER@ER@ET@ES@ET@EV@EU@EV@CZ@CZ@CZ@CZ@CZ@CZ@CZ@CZ@C 2442017A **TENNVA** 79 300 41.1 99.5 -2.7 19/266 19:18:53.280 19/266 19:18:56.727 3.448 G 16 CS1 100 PAGE OF 1330246 PAGE SIZE: 20 1 - 20 OF 26604917 MESSAGES 9



Thank you for your attention

Questions?

